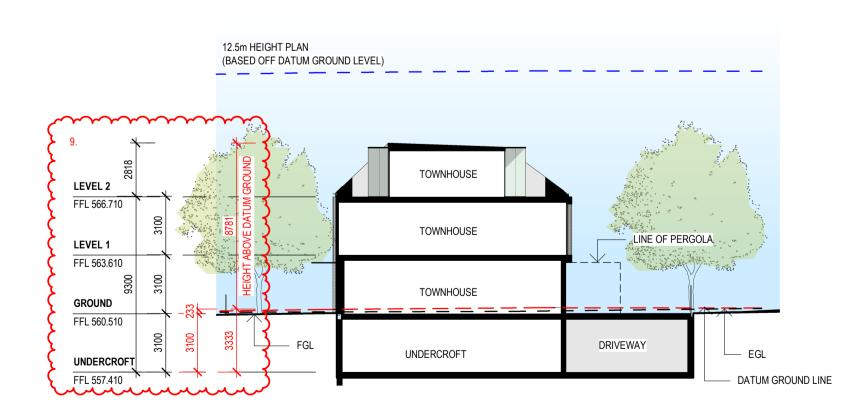


NORTH ELEVATION

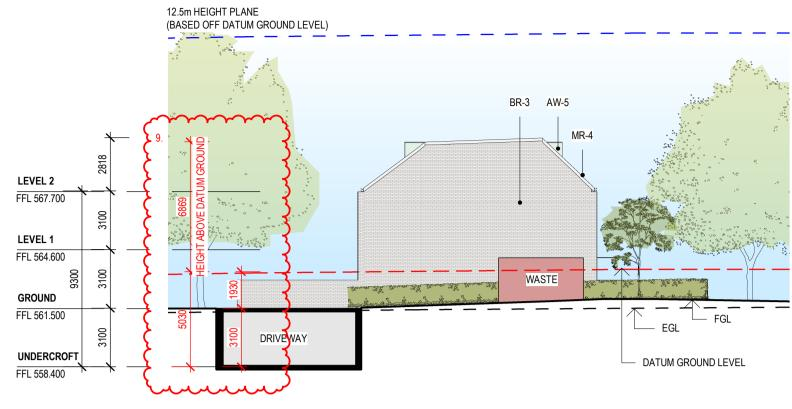


SOUTH ELEVATION

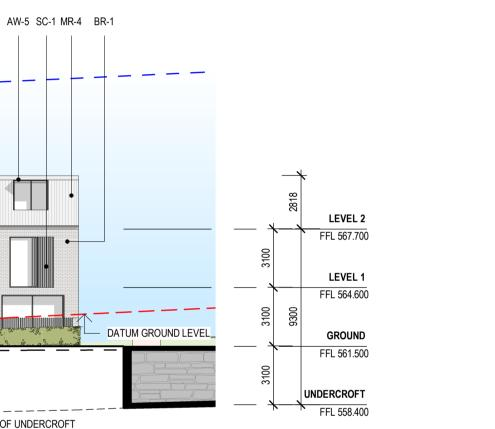


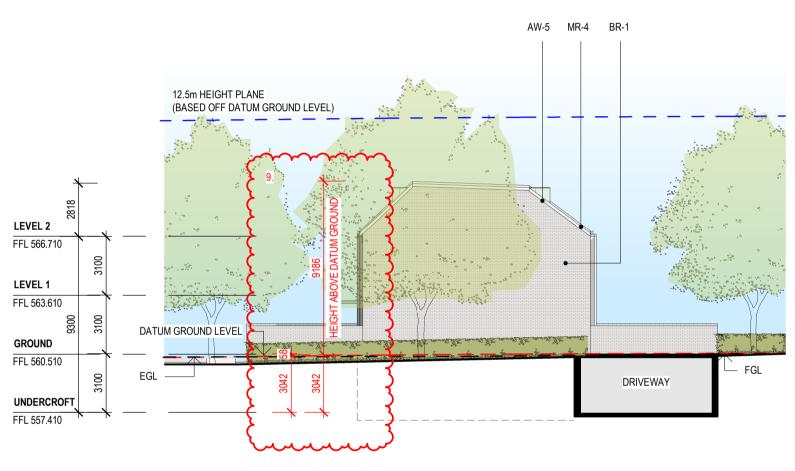
SECTION II

DATE 05.11.2021 REV DESCRIPTION ISSUE FOR 60% DA Α 11.02.2022 28.02.2022 ISSUE FOR 90% DA В С ISSUE FOR COORDINATION 04.03.2022 ISSUE FOR DA D ISSUE FOR DA - OVERALL HEIGHT DIMENSION ADDED 08.04.2022 ISSUE FOR FURTHER INFORMATION RESPONSE 25.07.2022

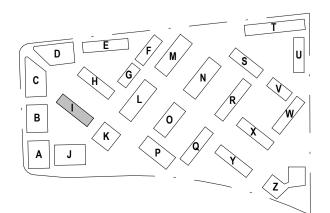


EAST ELEVATION





WEST ELEVATION





PROJECT

PROJECT No. **2128** 

DA FURTHER INFORMATION RESPONSE	
1.	SITE AREA UPDATE TO 58590m <sup>2</sup> AS PER CROWN TITLE.
2.	VERGE CROSSING TO HEYSEN ST ADJACENT BUILDING Z RECONFIGURED.
3.	EXISITING PARKING TO UNWIN ST REMOVED.
4.	PROPOSED PARKING TO UNIWIN ST RECONFIGURED.
5.	STAIR ADDED ADJACENT BUILDING U FOR VISITOR ACCESS & EGRESS.
6.	VISITOR PARKING TO CENTRAL DRIVEWAY UPDATED.
7.	SUBSTATION ADJACENT BUILDING L UPDATED FOR EVO ENERGY.
8.	PARKING CALCULATIONS UPDATED TO MATCH CHANGES TO UNWIN ST & CENTRAL DRIVEWAY.
9.	DIMENSIONS ADDED TO ELEVATIONS & SECTIONS TO SHOW BUILDING HEIGHT ABOVE DATUM GROUND LEVE
10.	BOUNDARY FENCE DETAIL PROVIDED.
11.	TYPICAL COURTYARD WALL DETAILS PROVIDED.
12.	INTERFACE & PRIVACY SECTIONS PROVIDED FOR CLARITY.
13.	BUILDING Z GARAGES REMOVED & REPLACED WITH STORAGE CAGES.
14.	DELIVERY & REMOVALIST VAN PARKING PROVIDED BY WAY OF LOADING ZONES AT 3 MAIN LOCATIONS.
15.	MAILBOX WALL DIMENSIONS ADDED.
16.	LIFT ACCESS FROM WALKUP APARTEMENTS REMOVED (BUILDINGS L, M, N, O, P).
17.	SIGNAGE & WAY FINDING UPDATES PROVIDED.
18.	STAGING BREAKUP UPDATED.
19.	CENTRAL DRIVEWAY ADJUSTED TO SUIT TCCS WASTE REQUIREMENTS.

## WESTON VILLAGE BLOCK 1 SECTION 82 WESTON

DRAWING No. AI201 DATE 2022

DRAWING TITLE BUILDING I - ELEVATIONS SCALE 1:200@A1