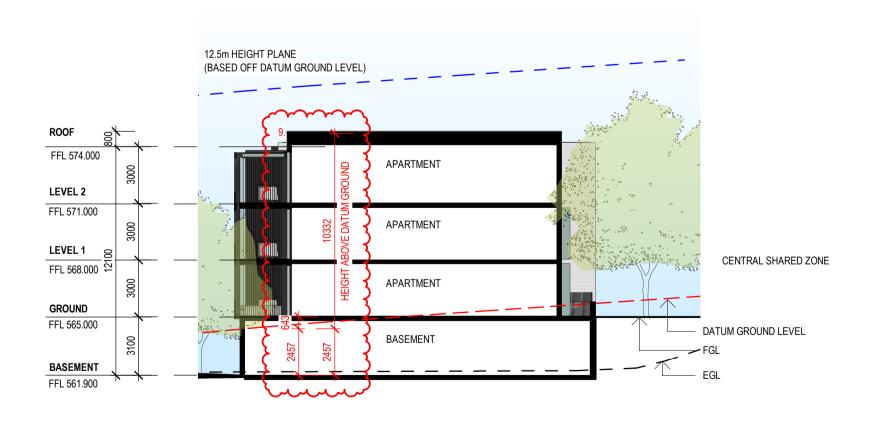


### **NORTH ELEVATION**

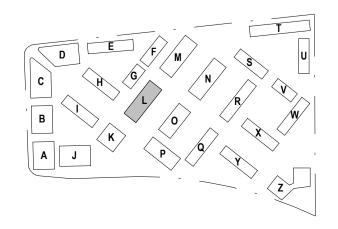


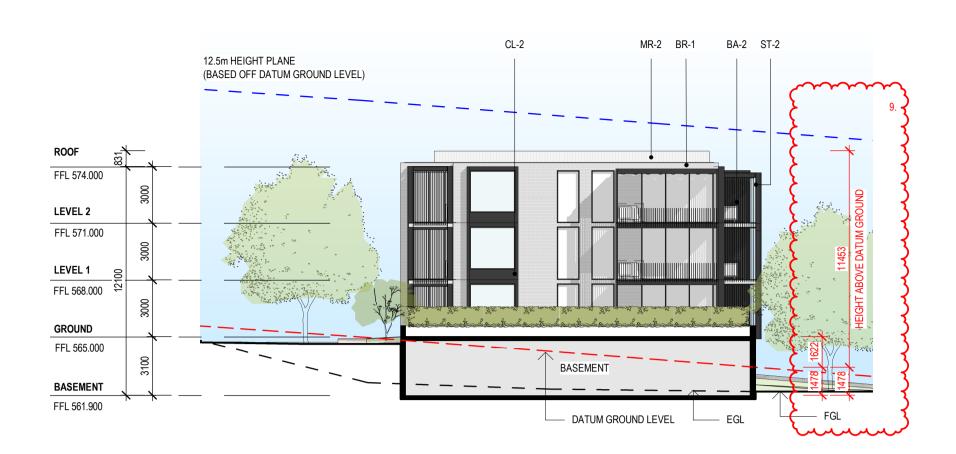
## SOUTH ELEVATION



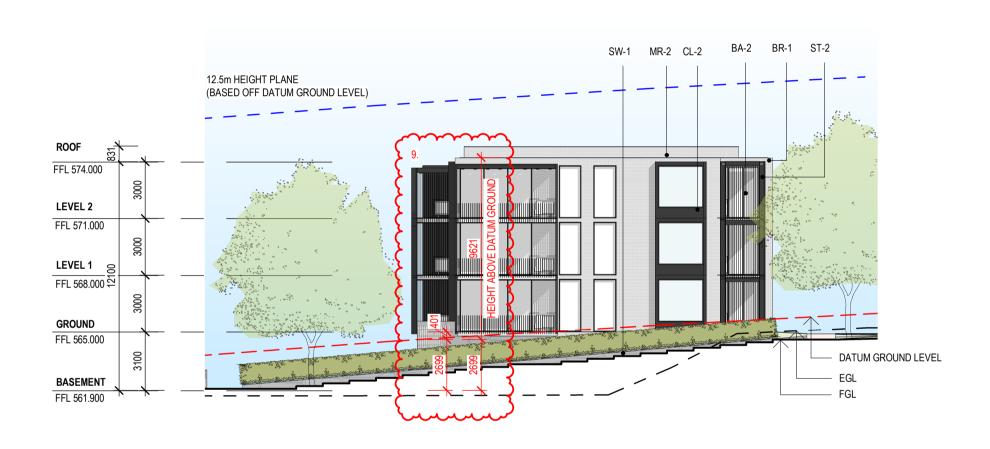
SECTION LL

REV	DESCRIPTION	DATE	
Α	ISSUE FOR 60% DA	05.11.2021	
В	ISSUE FOR 90% DA	11.02.2022	
С	ISSUE FOR COORDINATION	28.02.2022	
D	ISSUE FOR DA	04.03.2022	
Е	ISSUE FOR DA - OVERALL HEIGHT DIMENSION ADDED	08.04.2022	
F	ISSUE FOR FURTHER INFORMATION RESPONSE	26.07.2022	





### **EAST ELEVATION**



# WEST ELEVATION

# DA FURTHER INFORMATION RESPONSE 1. SITE AREA UPDATE TO 58590m² AS PER CROWN TITLE. 2. VERGE CROSSING TO HEYSEN ST ADJACENT BUILDING Z RECONFIGURED. 3. EXISITING PARKING TO UNIWIN ST REMOVED. 4. PROPOSED PARKING TO UNIWIN ST RECONFIGURED. 5. STAIR ADDED ADJACENT BUILDING U FOR VISITOR ACCESS & EGRESS. 6. VISITOR PARKING TO CENTRAL DRIVEWAY UPDATED. 7. SUBSTATION ADJACENT BUILDING L UPDATED FOR EVO ENERGY. 8. PARKING CALCULATIONS UPDATED TO MATCH CHANGES TO UNIWIN ST & CENTRAL DRIVEWAY. 9. DIMENSIONS ADDED TO ELEVATIONS & SECTIONS TO SHOW BUILDING HEIGHT ABOVE DATUM GROUND LEVEL. 10. BOUNDARY FENCE DETAIL PROVIDED. 11. TYPICAL COURTYARD WALL DETAILS PROVIDED FOR CLARITY. 13. BUILDING Z GARAGES REMOVED & REPLACED WITH STORAGE CAGES. 14. DELIVERY & REMOVALIST VAN PARKING PROVIDED BY WAY OF LOADING ZONES AT 3 MAIN LOCATIONS. 15. MAILBOX WALL DIMENSIONS ADDED. 16. LIFT ACCESS FROM WALKUP APARTEMENTS REMOVED (BUILDINGS L, M, N, O, P). 17. SIGNAGE & WAY FINDING UPDATES PROVIDED. 18. STAGING BREAKUP UPDATED. 19. CENTRAL DRIVEWAY ADJUSTED TO SUIT TCCS WASTE REQUIREMENTS. 20. WASTE ROOM CONFIGURATION UPDATED AS PER TCCS REQUIREMENTS.

 $\sim$ 



PROJECT **WES** BLOCK 1

M.AU PROJECT No. **2128** 

**WESTON VILLAGE** 

This drawing is copyright and remains the property of Stewart Architecture. This drawings is for development application purposes and not for construction.

BLOCK 1 SECTION 82 WESTON

DRAWING No.
DRAWING TITLE
SCALE
DATE
DATE
DATE

AL201

BUILDING L - ELEVATIONS

1 : 200 @ A1

2022