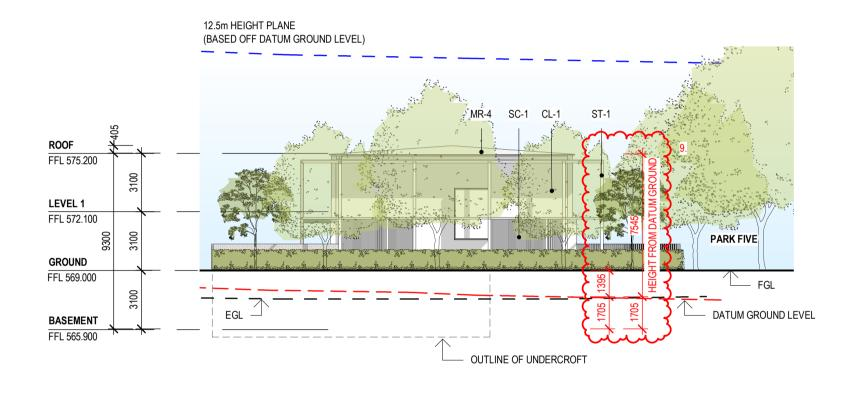
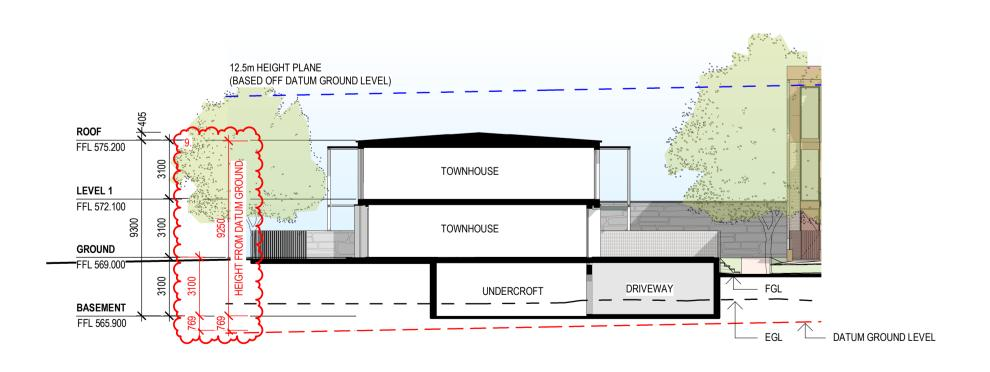


## **NORTH ELEVATION**



## **SOUTH ELEVATION**



## **SECTION SS**

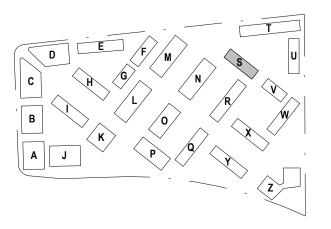
I		
REV	DESCRIPTION	DATE
Α	ISSUE FOR 60% DA	17.11.2021
В	ISSUE FOR 90% DA	11.02.2022
С	ISSUE FOR COORDINATION	28.02.2022
D	ISSUE FOR DA	04.03.2022
E	ISSUE FOR DA - OVERALL HEIGHT DIMENSION ADDED	08.04.2022
F	ISSUE FOR FURTHER INFORMATION RESPONSE	26.07.2022



## **EAST ELEVATION**



**WEST ELEVATION** 





PROJECT No. 2128

**WESTON VILLAGE** PROJECT BLOCK 1 SECTION 82 WESTON

This drawing is copyright and remains the property of Stewart Architecture. This drawings is for development application purposes and not for construction.

DRAWING No. AS201 DRAWING TITLE **BUILDING S - ELEVATIONS** SCALE 1:200@A1 DATE **2022** 

LIFT ACCESS FROM WALKUP APARTEMENTS REMOVED (BUILDINGS L, M, N, O, P).

 $\lambda$ 

PARKING CALCULATIONS UPDATED TO MATCH CHANGES TO UNWIN ST & CENTRAL DRIVEWAY.
DIMENSIONS ADDED TO ELEVATIONS & SECTIONS TO SHOW BUILDING HEIGHT ABOVE DATUM GROUND LEVEL.

TYPICAL COURTYARD WALL DETAILS PROVIDED.
INTERFACE & PRIVACY SECTIONS PROVIDED FOR CLARITY.
BUILDING Z GARAGES REMOVED & REPLACED WITH STORAGE CAGES.
DELIVERY & REMOVALIST VAN PARKING PROVIDED BY WAY OF LOADING ZONES AT 3 MAIN LOCATIONS.

18. STAGING BREAKUP UPDATED.

19. CENTRAL DRIVEWAY ADJUSTED TO SUIT TCCS WASTE REQUIREMENTS.

20. WASTE ROOM CONFIGURATION UPDATED AS PER TCCS REQUIREMENTS.

DA FURTHER INFORMATION RESPONSE

BOUNDARY FENCE DETAIL PROVIDED.

MAILBOX WALL DIMENSIONS ADDED.

SIGNAGE & WAY FINDING UPDATES PROVIDED.

SITE AREA UPDATE TO 58590m<sup>2</sup> AS PER CROWN TITLE.

VERGE CROSSING TO HEYSEN ST ADJACENT BUILDING Z RECONFIGURED.
EXISITING PARKING TO UNWIN ST REMOVED.
PROPOSED PARKING TO UNIWIN ST RECONFIGURED.

STAIR ADDED ADJACENT BUILDING U FOR VISITOR ACCESS & EGRESS. VISITOR PARKING TO CENTRAL DRIVEWAY UPDATED. SUBSTATION ADJACENT BUILDING L UPDATED FOR EVO ENERGY.