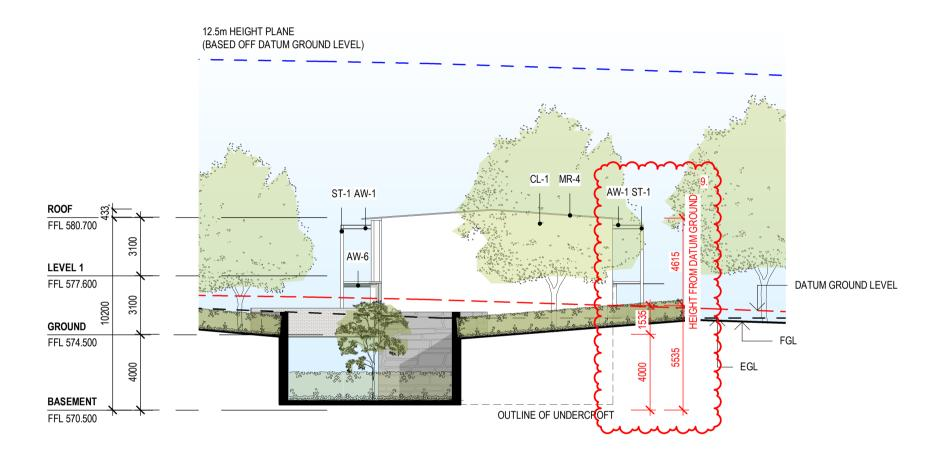
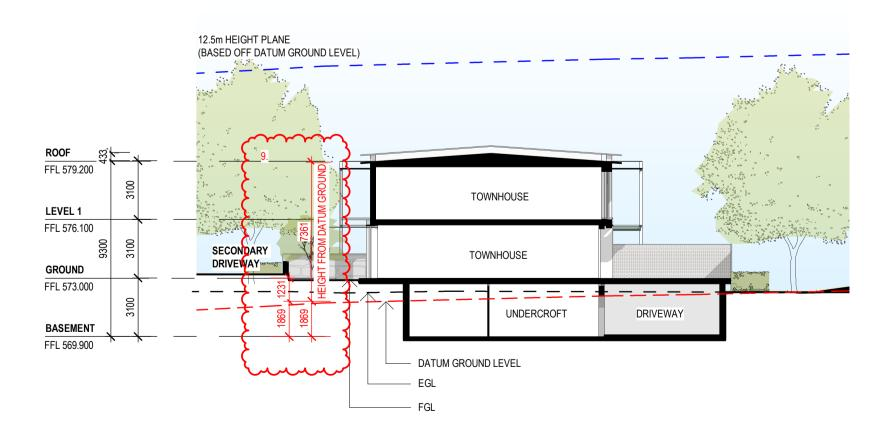


NORTH ELEVATION



SOUTH ELEVATION

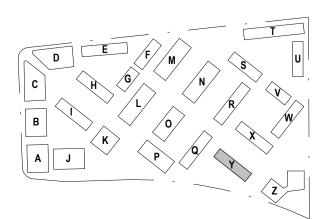


SECTION YY

		1	
REV	DESCRIPTION	DATE	
А	ISSUE FOR 60% DA	19.11.2021	
В	ISSUE FOR 90% DA	11.02.2022	
С	ISSUE FOR COORDINATION	28.02.2022	
D	ISSUE FOR DA	04.03.2022	
Е	ISSUE FOR DA - OVERALL HEIGHT DIMENSION ADDED	08.04.2022	
F	ISSUE FOR FURTHER INFORMATION RESPONSE	26.07.2022	I









PROJECT

1.	SITE AREA UPDATE TO 58590m <sup>2</sup> AS PER CROWN TITLE.
2.	VERGE CROSSING TO HEYSEN ST ADJACENT BUILDING Z RECONFIGURED.
3.	EXISITING PARKING TO UNWIN ST REMOVED.
4.	PROPOSED PARKING TO UNIWIN ST RECONFIGURED.
5.	STAIR ADDED ADJACENT BUILDING U FOR VISITOR ACCESS & EGRESS.
6.	VISITOR PARKING TO CENTRAL DRIVEWAY UPDATED.
7.	SUBSTATION ADJACENT BUILDING L UPDATED FOR EVO ENERGY.
8.	PARKING CALCULATIONS UPDATED TO MATCH CHANGES TO UNWIN ST & CENTRAL DRIVEWAY.
9.	DIMENSIONS ADDED TO ELEVATIONS & SECTIONS TO SHOW BUILDING HEIGHT ABOVE DATUM GROUND LEVEL
10.	BOUNDARY FENCE DETAIL PROVIDED.
11.	TYPICAL COURTYARD WALL DETAILS PROVIDED.
12.	INTERFACE & PRIVACY SECTIONS PROVIDED FOR CLARITY.
13.	BUILDING Z GARAGES REMOVED & REPLACED WITH STORAGE CAGES.
14.	DELIVERY & REMOVALIST VAN PARKING PROVIDED BY WAY OF LOADING ZONES AT 3 MAIN LOCATIONS.
15.	MAILBOX WALL DIMENSIONS ADDED.
16.	LIFT ACCESS FROM WALKUP APARTEMENTS REMOVED (BUILDINGS L, M, N, O, P).
17.	SIGNAGE & WAY FINDING UPDATES PROVIDED.
18.	STAGING BREAKUP UPDATED.
19.	CENTRAL DRIVEWAY ADJUSTED TO SUIT TCCS WASTE REQUIREMENTS.

WESTON VILLAGE BLOCK 1 SECTION 82 WESTON

This drawing is copyright and remains the property of Stewart Architecture. This drawings is for development application purposes and not for construction.

DRAWING No. AY201 DATE 2022

DRAWING TITLE BUILDING Y - ELEVATIONS SCALE 1:200@A1